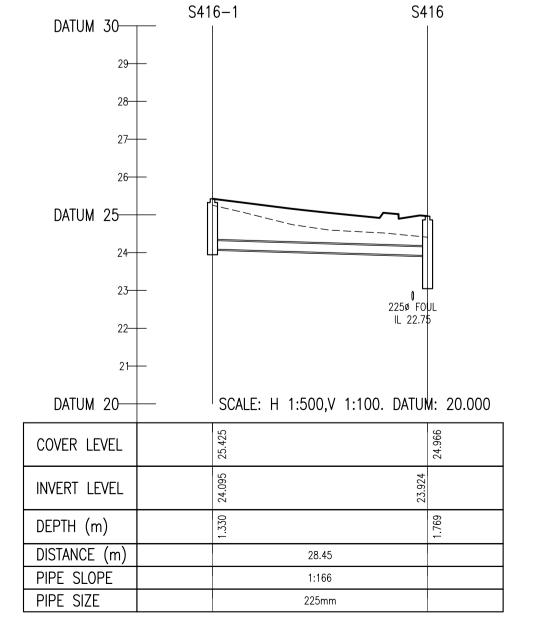
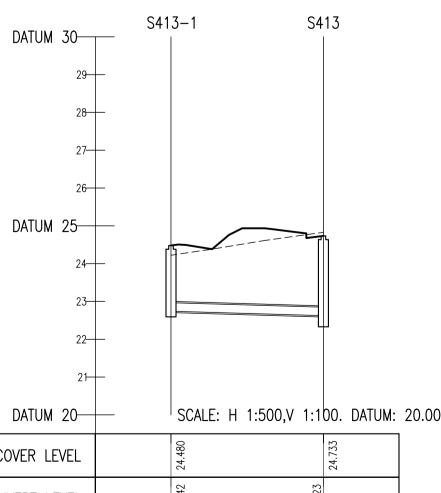
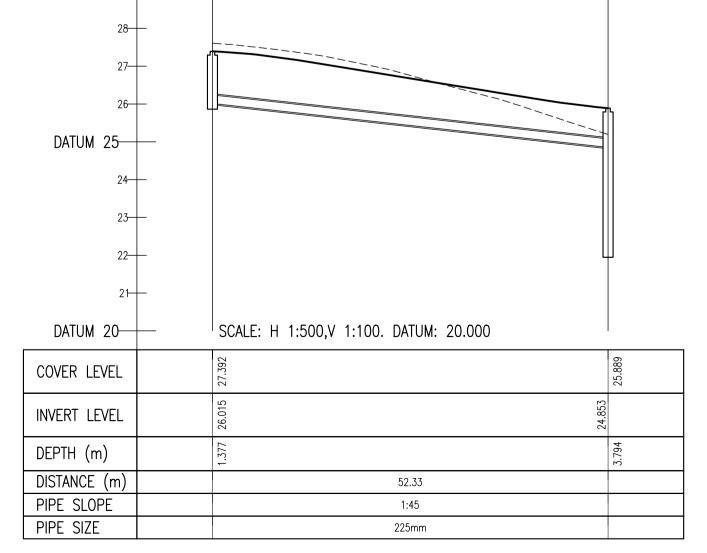


COVER LEVEL		21.066	23.184	21.542	20.637
INVERT LEVEL	20.450 20.420	•	20.420	20.281	
DEPTH (m)		555	2.764	NA	555
DISTANCE (m)		3.79	7.77	10.82	
PIPE SLOPE		1:126	1:200	1:200	
PIPE SIZE	ī	375mm	225mm	225mm	





21—						
DATUM 20-	SCALE:	H 1:500,V	1:1	00.	DATUM:	20
COVER LEVEL	24.480			24.733		
INVERT LEVEL	22.742		22.623			
DEPTH (m)	1.738			2.254		
DISTANCE (m)		20.16				
PIPE SLOPE		1:170				
PIPE SIZE		225mm				



S412-1

DATUM 30——

S412

DATUM 30-	F41	0–1 				S4	⊦11 	
29—	_							
28—	_							
27—	_							
26—	_ [_					
DATUM 25	[
24—	_							
23—	_							
22—	_							
21—	_							
DATUM 20		SCALE:	Н	1:500,V	1:100.	DAT	UM:	20.000

COVER LEVEL	26.141	25.141
INVERT LEVEL	24.825	
DEPTH (m)	1.316	3.242
DISTANCE (m)	27.01	
PIPE SLOPE	1:31	
PIPE SIZE	225mm	
	·	

COPYRIGHT OF THIS DRAWING IS RESERVED BY DBFL CONSULTING ENGINEERS. NO PART SHALL BE REPRODUCED OR TRANSMITTED WITHOUT THEIR WRITTEN PERMISSION.

1. ALL DRAWINGS TO BE CHECKED BY CONTRACTOR ON SITE AND ENGINEER INFORMED OF DISCREPANCIES BEFORE WORK COMMENCES

- 2. ALL LEVELS ARE IN METRES AND ARE RELATED TO ORDNANCE DATUM
- CONTRACTOR SHALL SATISFY HIMSELF AS TO THE ACCURACY OF PAVEMENT LEVELS ON SITE
- ALL WORKS TO BE CONSTRUCTED IN ACCORDANCE WITH THE NRA SPECIFICATION FOR

PRIOR TO COMMENCEMENT OF WORKS ON SITE

- ROAD WORKS UNLESS NOTED OTHERWISE 5. THIS DRAWING IS FOR PLANNING PURPOSES
- MANHOLE COVER LEVELS ARE TO CONFORM
- WITH FINISHED ROAD AND PATH LEVELS
- WHERE COVER TO PIPE IS LESS THAN 1200mm (ROAD/PATH/VERGE) OR 900mm (OPEN SPACE) SURROUND PIPE IN MINIMUM 150mm CONCRETE

---- EXISTING GROUND PROFILE PROPOSED GROUND PROFILE

REV. DATE DESCRIPTION PLANNING SHD STAGE 3 DESIGNED DMW PREPARED

DATE OCT 2019 CHECKED

Upper Ormond Quay, Dublin 7, Ireland. PHONE +353 1 400 4000 FAX +353 1 400 4050

WATERFORD OFFICE Unit 2, The Chandlery, 1-2 O' Connell Street, Waterford, Ireland.

PHONE +353 51 309 500 FAX +353 51 844 913

DBFL Consulting Engineers EMAIL info@dbfl.ie SITE www.dbfl.ie

STRATEGIC HOUSING DEVELOPMENT AT COLPE WEST, DROGHEDA, CO. MEATH

DRG. TITLE

LONGITUDINAL SECTIONS THROUGH SURFACE WATER SHEET 5

SHANNON HOMES DROGHEDA LTD.

SCALE AS SHOWN @A1 FILE REF. 170092-3081

170092-3085